

#### Healthy Communities Active Transportation Conference May, 2011





### Public Input vs. Black Box

- The purpose of inventory and analysis is to help inform decisions - not make them
- · Public input is just as important an input as any other analysis
- Should integrate public input into the GIS system



Too many variables to use GIS in a practical cost effective way to determine an "ideal" network

### **ROW Database Conventions**

- Use road centerline data for all improvements within a road ROW
- Ties to standard road referencing systems
- Use right side / left side based on line direction to record things like sidewalks
- This permits mapping sidewalks at a number of scales
- Typically use state base so we can look beyond municipal boundaries

Point based

signalized vs

unsignalized

intersections

controller

Different databases for

crossing , signal and



For network planning what is important is that there is a path along side the road, the nature of the setback, the width of the path and how many driveways it crosses. The exact location of the centerline does not matter


### Independent Trail Database Conventions

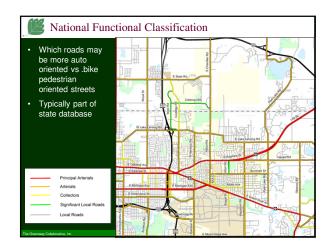
- Housed in a separate layer from the roadways
- · Depth of information collected depends on the budget
- Need to at least address function - is it a true shared-use path or just a local trail or walkway
- · Status is important
  - Existing
  - Under development
  - Planned
  - Proposed

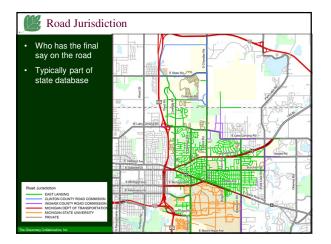


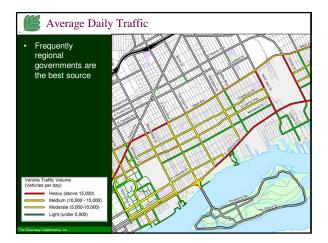


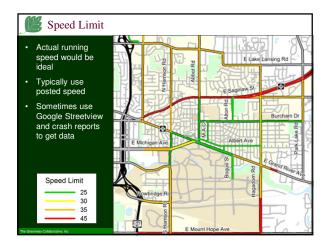
Setting up a database for an intersection can be rather complex



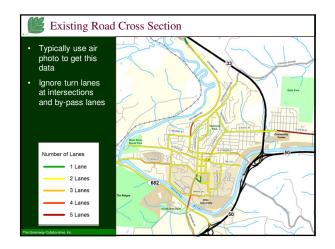


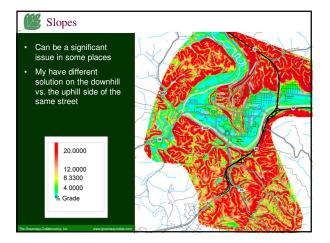


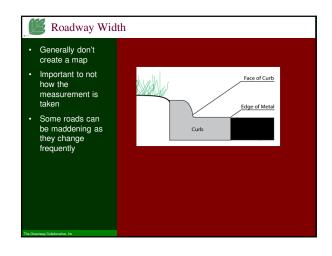




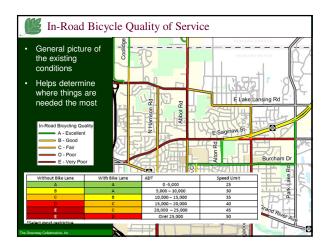








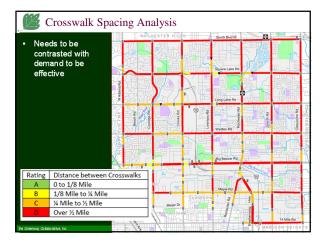


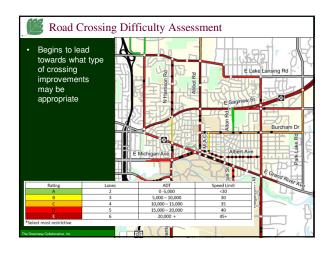


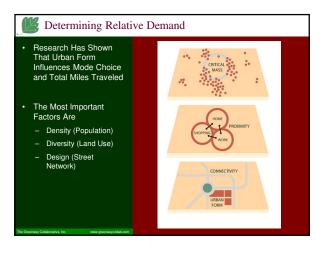


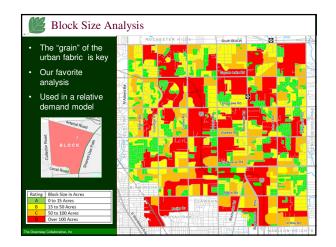


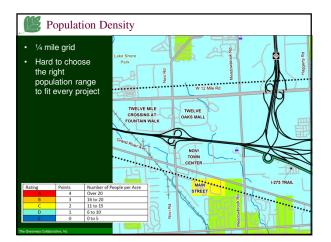




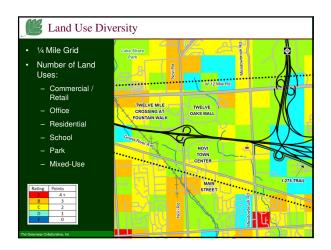


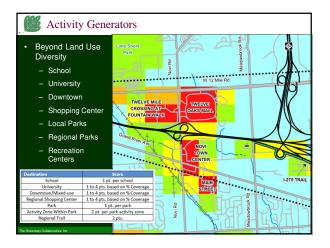


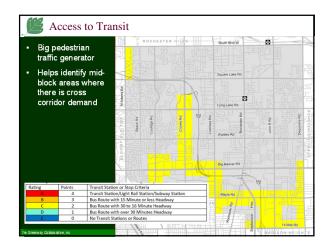


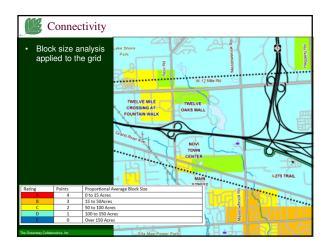


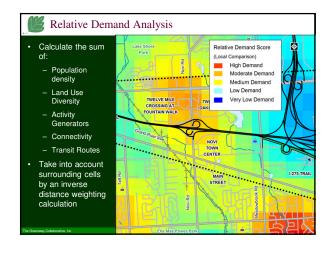


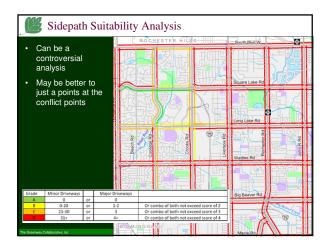




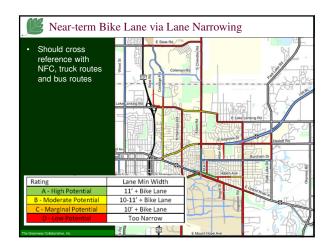




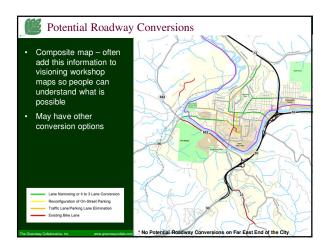




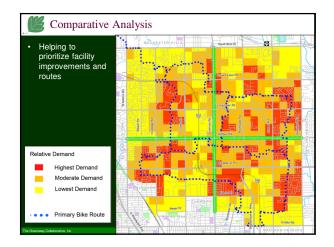


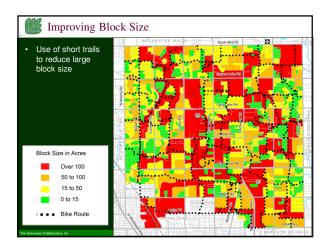




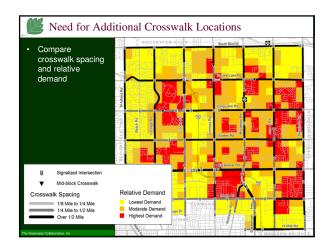


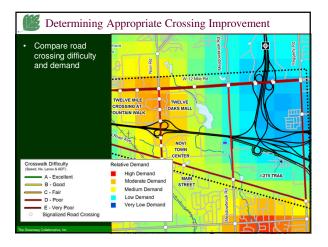




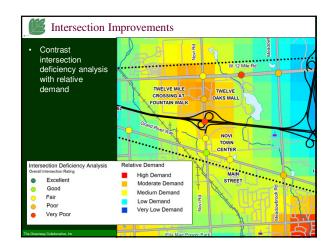


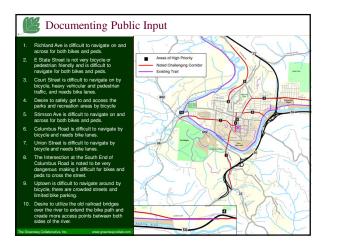






Healthy Communities Active Transportation Conference May, 2011





Questions or Comments



Norm Cox, LLA, ASLA The Greenway Collaborative, Inc. 205 Nickels Arcade Ann Arbor, MI 48104 734-668-8848

norm@greenwaycollab.com www.greenwaycollab.com

The Greenway Collaborative, Inc

